		Site	#	CL-128
age	1	of	3	Pages

KENTUCKY HISTORIC RESOURCES INVENTORY

1.	Name of Site: Stone House on Kentucky River	16.	Date: Ca. 1835	Γ	3]
2.	Prehistoric Site Building X Object	17	Style:]	_]
3.	Location: West side KY 55, 1/2 mile		Transitional Fed/Greek]]	С]
,	south of U.S. 42 at Frestonville	18.	Architect/Builder:			
4.	ADD/County: Carroll [021]	19.	No.of Stories: two plus attic		C	1
5.	Original Owner:	20.	Original Floor Plan: Central Passage	[I]
6.	Other Names:		Single Pile X Double Pile	N.A.		
7.	Owners Name:	22.	Roof Form & Original Material: Gable			
	Fred Oney	23.	Structural Material:			
8.	Owners Address:	-	Stone		В	
	216 Ninth Street	24.	Exterior Finish: Stone	1	S	1
9.	Carrollton, Kentucky 41008 Evaluation:	25.	Foundation Material:	-	-	
	National Register [D]		Stone	[Α]
9	Status & Date: Nat.Landmark Nat.Register Local Landmark Landmark Cert. HABS/HAER		Major Alterations: Moved Wall Treat. Additions None X Outbuildings:			
11.	N.R.Group		None	[0]
-,-	District Name [] Mult.Resource Area []		Original Use: Residence	[Α]
12.	Thematic Name Early Stone Bldgs. [] Historical Theme:		Present Use: Vacant		٧	
	Primary: Architecture [C] Secondary: []		Condition: Fair-Poor]
	Other: []	31.	Endangered	Yes	X	_
13.	One of two early stone houses in county. The other Greek Revival. This one a good example of transitional period.	31.	Attach Photos Roll: 18 Photo Nos: 29 Attach Photos Roll: 28 Photo Nos: 29	No - 35		
14.	History:					

^{15.} Source of Historical Information:

^{33.} Prepared by: Carolyn Murray Wooley
34. Organization: Kentucky Heritage Council
35. Date: June 1984

KENTUCKY HISTORIC RESOURCES INVENTORY

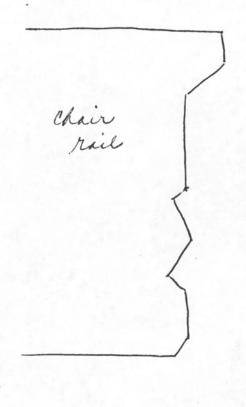
36. UTM Point of Primary Building: 37. USGS Quadrant: 16.657100. 4281770 Larrallon	38. G.I.S. Mod. [] 39. Coordinate Accuracy []
40. UTM Points of Boundary: A. 16.657500.4281850 C. 16.656800.428183 B. 16.657140.4281550 D. 16.657240.42821	70 F.
41. Total Acreage in Present Property: . 42. Acreage I	included in Nominated Boundary: 148
A3. Site Plan and Boundary Description and Justification: N Act unclassed Rodrmestic a Part of R. Bis C-D are with	ay a.B.C.D as shown repeated in the property bine; a creek.
Stone A E	

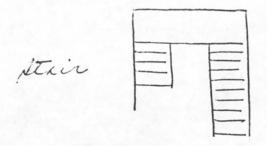
44. Description and House Plan:

Five bay, two story, central passage, dry stone house, ca. 22 X 46 with two story, two bay ell all built at the same time. Interior chimneys each gable end flanked by square attic windows. Tooled masonry, best at corners, mortar flat, has some concrete like CL-8 and HY-NC-71. Wooden lintels, medium width mitered corner frames, square sills. Had one story flat roofed Greek Revival porch (now fallen).

Center passage hall has open U stair, dropped newells, closed stringer. Four panel doors and frames are Greek Revival, 7" wide baseboard. Very late chair rail (mostly cut off). Victorian woodwork in ell and Victorian newell. Mantel? (with full columns.)

Concrete black addition on hear of ell.





base board
7" tale

JUN 6 1000

WASO Form - 177 ("R" June 1984)

☐ dates

boundary selection

UNITED STATES DEPARTMENT OF THE INTERIOR NATIONAL PARK SERVICE

NATIONAL REGISTER OF HISTORIC PLACES EVALUATION/RETURN SHEET

Stone House on I	Kentucky River (Early Stone			_
Buildings of Ken			cubstant	ive Revie	W
Carroll County			Suppos		IIIII C IOOF
KENTUCKY					orking ito.
					ed. Reg. Date: 7/4/85 - 7/21/85
				Ad	ction:ACCEPT
resubmission					
	rson or local governme	ent			REJECT
owner objection				Fe	ederal Agency:
appeal	1)				
Substantive Review:	sample	☐ request	Пар	peal	☐ NR decision
Reviewer's comments:					
					Potus
Λ ,	,			Re	ecom./Criteria
As barn	(not de describe	mil. 1)	pontil	h this ? Re	eviewer Asenfacel
01	Con ace	crused,) cory a	July Di	scipline Arch Hest
Please	desariha	itand 1	when) Da	nte 7//5
		a cooler 1	its co	ndeto	see continuation sheet
Nomination returned for	or:technical co	orrections cited belo	ow as	nd its 1	relationship to house
	11	reasons discussed b		its chi	macker (con We).
			1. 4		
1. Name			WW	at la	the concrete block
2. Location			0	Eddit	ion? What is the
3. Classification			k	suild	ing transitional
Category	Ownership		Status	2	of Present Use to 7 Itow
	Public Acquis	sition	Accessible	rorn	and to the
4. Owner of Property			_	earle	I is early ! (Significant
5. Location of Legal De	escription			Statei	nent is madequate
				11.	1
6. Representation in Ex				She	il is no context relat
Has this property been	determined eligible?	☐ yes	□ no	to con	er) or analysis of
7. Description				this	bldg 0
Condition		Che	ck one		Chart
excellent	deteriorated		unaltered		Check one
good	ruins	-	altered		moved date
fair	unexposed				
Describe the present and	d original (if known)	physical appearance	е		
summary paragraph					
completeness					
☐ clarity					
☐ alterations/integrity					

8. Significance
Period Areas of Significance—Check and justify below
Specific dates Builder/Architect Plenn file in blank Statement of Significance (in one paragraph)
summary paragraph completeness clarity applicable criteria justification of areas checked relating significance to the resource context relationship of integrity to significance justification of exception other
9. Major Bibliographical References
10. Geographical Data
Acreage of nominated property Ouadrangle name UTM References
Verbal boundary description and justification
11. Form Prepared By
12. State Historic Preservation Officer Certification
The evaluated significance of this property within the state is:
nationalstatelocal
State Historic Preservation Officer signature
title date
13. Other
Maps Photographs Other
Questions concerning this nomination may be directed to
Signed Caul D Share Date 7-21-85 Phone:

Form	KHC198	5-2
Page	1 of 3	_ pages

KENTUCKY HISTORIC RESOURCES Individual Inventory Form

Resource	#	CL-128	
Carroll		County	

Destructive and		
1. Name of Resource: Stone House on Kentucky River	16. Date: Original Building ca. 1835 Addition	1 7
2. Original Owner: Not Known	17. Style:	1
3. Other Names:	Transitional Federal-Greek	[21-31]
4. Prehistoric Site Building χ Object Historic Site Structure Other	18. Architect/Builder: Not Known	
5. Location: west side Kentucky 55, one-half mile south of U.S. 42, at	19. No. of Stories: Two 20. Original Floor Plan: Central Passage	[2.0]
Prestonville 6. Owner's Name: Fred Oney	21. Single Pile X Double Pile N.A 22. Roof Form & Material: Original	١.
7. Owner's Address:	Gable Not Original 23. Structural Material:	· ·
216 Ninth Street Carrollton, Kentucky 41008	Stone 24. Exterior Material: Stone	IS
8. Evaluation: [G] 9. Recognition & Date: Nat.Landmark Local Landmark	25. Foundation Material:	[c
Nat.Register HABS/HAER Highway Marker KY Inventory X KY Landmark Certificate	26. Major Alterations: None Moved/Rebuilt Other Additions y	1 3
10. N.R.Status & Date: 11. N.R.Group:	27. Special Features:	
District Name: [] Mult.Resource Area: []	28. Outbuildings: None	[0]
Thematic Name: Farly Stone Buildings 1 12. Historical Theme:	29. Original Function: Residence	[01A]
Primary: Architecture [030] Secondary: []	30. Present Use: Vacant	[9V]
Other:	31. Condition:	
13. Statement of Significance:	32. Endangered: Yes	l F
This house is one of two dry-stone houses in Carroll County. The other one is Greek	Lack of Repair No	X
Revival. This one is a good and rare example of the transitional Federal-Greek Revival period.	33. Attach Photos: Roll: 28 Photo Nos-29-35 No. of Slide	es: X
1 1		
14. History:		
Not Known		

15. Source of historical information and/or contact person:

34. Prepared by: Carolyn Murray-Wooley
35. Organization: Kentucky Heritage Council
36. Date: June 1984
37. New Survey Resurvey X

KENTUCKY HISTORIC RESOURCES INVENTORY


36. UTM Point of Primary Building: 37. USGS Quadrant: 16.657100. 4281770 Carrollon	38. G.I.S. Mod. [] 39. Coordinate Accuracy []
40. UTM Points of Boundary: A. 16.657500.4281850 C. 16.656800.428185 B. 16.657140.4281550 D. 16.657240.428217	
41. Total Acreage in Present Property: . 42. Acreage Inc	cluded in Nominated Boundary: 148
Ann A armitte de Part of a Bis a C-D are with drawn to inclu ariginal parm from the house from t	beg A.B.C. Das shown pendencies remain. ich the property bie; a creek. Boundary are a partion of the which can be seen use. The barn is buting waterbuting building


44. Description and House Plan:


Five bay, two story, central passage, dry stone house, ca. 22 X 46, with two story, two bay ell all built at the same time. Interior chimneys each gable end flanked by square attic windows. Tooled masonry, best at corners, mortar flat, has some concrete like CL-8 and HY-NC-71. Wooden lintels, medium width mitered corner frames, square sills. Had one story flat roofed Greek Revival porch (now fallen).

Center passage hall has open U stair, dropped newells, closed stringer. Four panel doors and frames are Greek Revival, 7" wide baseboard. Very late chair rail (see drawing) (mostly cut off). Victorian woodwork in ell and Victorian newell. Mantel with full columns.

Concrete block addition on rear of ell is a 20th century kitchen. It is not in harmony with the rest of the house, but it cannot be seen from the front.







United States Department of the Interior National Park Service

National Register of Historic Places Inventory—Nomination Form



Continuation sheet

Item number

Page 147

Multiple Resource Area Thematic Group dnr-11

Sta	te Barren County and oth	ners, KENTUCKY	Co	VER Mmy Schloge 1/8
Non	nination/Type of Review			Date/Signature
1.	Bloody Bucket Tavern	Substantive Review	Keeper	
			Attest	
2.	Stone House on Bracken	Emistantive Havita	Keeper	Asch (age) 1/8/87
	Creek		Attest	
3.	Stroube House	Svent water and the	Keeper	ASchlage 1/8/87
			Attest	
4.	Chalfant, Mordecai,	Substantive Review	Keeper	Ashlage 1 1/8/87
	nouse		Attest	
5.	Rock Spring Warehouse	Substantive Review	Keeper	A Schlage 1/8/87
		Transaction 1	Attest	
6.	Stone House on DOE/O	WNER OBJECTION	Keeper	Ashlagel 1/8/8
	Garrison Creek	Substantive Review	Attest	
7.	Tanner, John, House	Substantive Review	Keeper	ASchlage 1/8/8:
			Attest	
8.	Watts House	Swiffantilye Restor	Keeper	Axhlagel 1/8/87
			Attest	
9.	Ogburn, Henry, House	SWITCHILD REVIEW	Keeper	ASchlagel 1/8/85
			Attest	7 / 10
10.	Stone House on Kentucky	Cubakant	Keeper	Schlagel 1/8/8
	River	Substantive Review	Attest	0

87000151

WASO Form - 177 ("R" June 1984)

boundary selection

UNITED STATES DEPARTMENT OF THE INTERIOR NATIONAL PARK SERVICE

NATIONAL REGISTER OF HISTORIC PLACES EVALUATION/RETURN SHEET

Stone House on Ker	ntucky River (Early	y Stone Buildings of	f	
	luegrass and Pennyr			
Carroll County			11,105	
KENTUCKY		Substantive	Revieworking No. 6/6/85	
			Fed. Reg. Date: 2/2/88	
			Date Due:	alara .
M			Action:ACCEPT/-8-8	7
resubmission			RETURN	-
	n or local government		REJECT	
owner objection			Federal Agency:	
appeal	1			
Substantive Review:	sample	request appear	al NR decision	
Reviewer's comments:			Λ	
the pe	transchten riod	re example of	Recom./Criteria //Cleft C Reviewer // Aschlaged Discipline // B1 see continuation sheet	st
Nomination returned for	:technical correctionsubstantive reasons			
1. Name				
2. Location				
3. Classification				
Category	Ownership Public Acquisition	Status Accessible	Present Use	
4. Owner of Property				
5. Location of Legal Des	cription	•		
6. Representation in Exis	sting Surveys			
Has this property been de	etermined eligible?	yes 🗆 no	•	
7. Description				
Condition		Check one	Check one	
excellent	deteriorated	unaltered	original site	
good	ruins	altered	moved date	
fair	unexposed			
Describe the present and	original (if known) physica	I appearance		
summary paragraph completeness clarity alterations/integrity				
dates				

8. Sign	ificance			100
Period	Areas of Signific	ance—Check and justify	below	
Specific	datas	Builder/Archited	*	
	ent of Significance (in			
	mary paragraph			
	pleteness			
clar	licable criteria			
	ification of areas che	cked		
	ting significance to th			
on con				
	tionship of integrity			
oth	ification of exception			
LI Oth	er			
				Line South and
			The state of the s	N - A - A - A - A - A - A - A - A - A -
9. Maj	or Bibliographical Re	ferences	Britis 12 25	
10. Ge	ographical Data			1941/34
Acreage	e of nominated prope	rty		
	ngle name			
UTM R	References			
Verbal	boundary description	and justification		
V CI Dai	boundary description	and justimodition		
11. Fo	orm Prepared By			
		ion Officer Certification		
The ev	aluated significance o	f this property within th	ne state is:	
	national	ctata	local	
	national	state	_10001	
State F	Historic Preservation (Officer signature		
title		date		
13. 01	ther			
☐ Ma				
	otographs			
□ Otl	ner			
Questi	ons concerning this n	omination may be direc	ted to	
		, , , , , , , , , , , , , , , , , , , ,		
Signed			Date	Phone:
JIGUICU				I IIIII I

Please refer to the map in Ogburn, Henry, House for this property

Reference Number: 87000149







